## 8. UJŚCIE JEZUICKIE – SZCZUCIN



The Małopolska section of the Wiślana Trasa Rowerowa (Vistula Cycle Route) terminates in Szczucin. Ujście Jezuickie marks the beginning of the over 30-kilometre route which is separated from vehicle traffic. In Wietrzychowice you can head southwards on VeloRaba and get to Tarnów and. further, to Nowy Sacz and Zakopane.

## Sights worth seeing:

- » Zalipie the town whose inhabitants still cultivate the tradition of original house painting with floral patterns painted both outside and inside buildings (Felicia Curvło's Household. muzeum.tarnow.pl; House of Women Painters in Zalipie, dommalarek.pl).
- » The Museum of Road Building in Szczucin (www. gddkia.gov.pl/whd).
- Places for rest breaks on the route (Cyclist Service Points):
- » Ujście Jezuickie, Pawłów, Szczucin

## Bicvcle trails:

<

ш

» Greenways Amber Trail - almost 250 km for advanced cyclists: the trail crosses VeloMałopolska routes several times; starts in Lipnica Murowana; starts in Borusowa and terminates in Lipnica Murowana (www.greenways.org.pl).

## Interesting fact:

Zalipie is also known for its dumplings (pierogi) with the unusual stuffing of sweet cabbage and sausage. You will find them under the local name of Zolipskie pirogi and they will be served on plates decorated with hand-painted floral patterns.



You will need to take a ferry from Wietrzychowice to Siedliszowice on the Dunajec (a free-of-charge ferry operates all year round, in high season 6am-8pm, in low season 6am-6pm, phone: +48 1467412307, www.pzdtarnow.com). In the vicinity of the ferry crossing (approx. 10 km) the route goes along a public road with low traffic intensity. Make sure you have your own provisions, because the majority of the section runs at some distance from residential areas. While planning your journey, you should take into consideration that it is impossible to travel from Szczucin with a bicycle by alternative means of public transport. It is advisable to return via VeloDunaiec, to Bogumiłowice railway station.

### **Tourist information:**

Tarnów Information Centre, Rvnek 7, 33-100 Tarnów, phone: +48 146889090. it.tarnow@msit.malopolska.pl, www.it.tarnow.pl

novation.

» maps in electronic versions and for printing; » gpx tracking including suggested detours around sections currently under construction/re-

Download from the website:

## narowery.visitmalopolska.pl/mapy

If you have any comments regarding damaged bicycle infrastructure on VeloMałopolska routes. please report them to the following email address: narowery@umwm.malopolska.pl



# ര ~ S 0 Q rowery.visitmalo

**EXISTING** and planned

VeloMałopolska routes

Vistula Bicycle Route

VeloDunalec

VeloNatura

VeloMetropolls

15 Muszyna VeloRaba VeloPradnik Zakopane VeloSkawa mn.p.m. | Sanikowice, Miechowice Wielkie Szczucin 32,1 km MOR Pawłów Odmet MOR Ujście Jezuickie 8.0 km 15.9 km 26.0 km 175 165 25

Nowy Targ

10

Wieliczka

11 Nlepolomice

Dębno

Oświecim

14 13

Zator

12

**VeloMałopolska** is a network of bicycle routes of European standards, which run through whole the Małopolska region. One of them is the Vistula Cycle Route (WTR), which is a national route, and at the same time, it is connected to the international EuroVelo4 routes (VeloMetropolis is located within the terrain of the region), as well as the EuroVelo11 (VeloNatura). A characteristic feature of the WTR Vistula Route is its slight gradient and a distance from urban areas. Alongside all the VeloMałopolska routes there are Cyclist Service **Points** (Cyclist Service Points) with such amenities

as for instance maps of the surroundings, sheds where it is possible to take shelter in case of rain. service tools, grilling equipment, or toilets.

Szczucin

Zakliczvn

Nowy Sącz

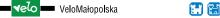
Brzesko

Bicycle Friendly Places (MPR) complement the offer of the region within the range of bicycle tourism. These are accommodation facilities. gastronomic places, tourist attractions, as well as other facilities adjusted to cyclists' needs. These are places where it is possible to store a bicycle and luggage safely, to avail oneself of tools for basic repairs, as well as to obtain information useful for planning the further journey.









 VeloMałopolska - planned route •••• Other bicycle trails, steep inclines



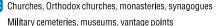
Cyclist Service Points (MOR). Shelters for rest breaks Cyclist-Friendly Places



🐄 î 🕲

Castles, castle ruins, palaces

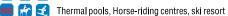
Other historical buildings, heritage parks, historic fortified settlement 🧲 😜 ይ



Sites on the Wooden Architecture Trail



ferry, swimming pools or beach, river ferries





Mountain shelters, camp sites Tourist Information, UNESCO sites



Monuments of technology, bunker, other tourist attractions (\$\sqrt{240}\$ Rocks, Caves, passes; elevation points

Natural attractions, nature reserves Boundary of national park, landscape park, Malopolska Volvodeship

Motorways, roads: national, Inter-regional other Railways with stations and stops

